
Urban Trails East Bay: Oakland, Berkeley, Fremont, Richmond

The East Bay region of the San Francisco Bay Area is a vibrant and diverse hub of urban trails that offer a unique blend of nature, culture, and history. From the bustling streets of Oakland to the serene shores of Lake Merritt, and from the historic hills of Berkeley to the industrial landscapes of Fremont and Richmond, there's an urban trail for every taste and interest.

Oakland

Oakland is a city of contrasts, with a rich history and a vibrant present. The city's urban trails reflect this diversity, offering a wide range of experiences.



Urban Trails East Bay: Oakland * Berkeley * Fremont *

Richmond by Alexandra Kenin

4.6 out of 5

Language : English

File size : 93632 KB

Text-to-Speech : Enabled

Screen Reader : Supported

Enhanced typesetting : Enabled

Word Wise : Enabled

Print length : 272 pages

Lending



: Enabled

• Lake Merritt Trail: This 3.2-mile loop trail encircles Lake Merritt, a beautiful saltwater lake in the heart of Oakland. The trail is a popular spot for walking, running, biking, and birdwatching.

- Jack London Square Trail: This 1.5-mile trail follows the Oakland
 Estuary from Jack London Square to the Port of Oakland. The trail
 offers stunning views of the waterfront and the San Francisco skyline.
- Temescal Creek Trail: This 4.5-mile trail follows Temescal Creek through the Temescal and Piedmont neighborhoods. The trail is a great way to escape the hustle and bustle of the city and enjoy some peace and quiet.

Berkeley

Berkeley is a world-renowned center of education and culture. The city's urban trails reflect this intellectual and artistic heritage.

- University of California, Berkeley Campus Trail: This 2.5-mile trail winds through the beautiful campus of UC Berkeley. The trail passes by historic buildings, lush gardens, and world-class museums.
- Cesar Chavez Park Trail: This 1.2-mile trail follows the Berkeley
 Marina from Cesar Chavez Park to the Berkeley Pier. The trail offers
 stunning views of the San Francisco Bay and the Golden Gate Bridge.
- Tilden Regional Park Trail: This 20-mile trail network winds through the rolling hills of Tilden Regional Park. The trail offers a variety of hiking, biking, and horseback riding trails.

Fremont

Fremont is a city with a rich industrial history. The city's urban trails reflect this heritage, offering a unique glimpse into the city's past.

 Ardenwood Historic Farm Trail: This 2.5-mile trail winds through the grounds of Ardenwood Historic Farm, a living history museum that tells the story of California's agricultural past.

- Coyote Hills Regional Park Trail: This 15-mile trail network winds through the rolling hills of Coyote Hills Regional Park. The trail offers a variety of hiking, biking, and horseback riding trails.
- **Tesla Trail:** This 1.5-mile trail follows the path of the original Tesla Coil, a groundbreaking invention that revolutionized the world of electricity.


Richmond

Richmond is a city with a rich cultural and ethnic heritage. The city's urban trails reflect this diversity, offering a unique glimpse into the city's past and present.

- Rosie the Riveter/World War II Home Front National Historical Park Trail: This 1-mile trail tells the story of Rosie the Riveter, an iconic symbol of the American home front during World War II. The trail passes by the Rosie the Riveter Memorial and the Richmond Shipyards.
- Point Richmond Trail: This 2.5-mile trail follows the shoreline of Point Richmond, offering stunning views of San Francisco Bay and the Golden Gate Bridge. The trail is a popular spot for walking, running, and biking.
- Miller/Knox Regional Shoreline Trail: This 6-mile trail follows the shoreline of the Miller/Knox Regional Shoreline, a beautiful natural area that is home to a variety of wildlife.

The East Bay region of the San Francisco Bay Area is a treasure trove of urban trails that offer a unique blend of nature, culture, and history.

Whether you're looking for a leisurely stroll, a challenging hike, or a glimpse into the past, you're sure to find the perfect trail for you.



Urban Trails East Bay: Oakland * Berkeley * Fremont *

Richmond by Alexandra Kenin

4.6 out of 5

Language : English

File size : 93632 KB

Text-to-Speech : Enabled

Screen Reader : Supported

Enhanced typesetting : Enabled


Word Wise : Enabled

Print length : 272 pages

Lending




: Enabled



The Essential Guide to Angler Quick Reference: Your Comprehensive Pocket Companion to Fishing Success

Embark on an unforgettable fishing adventure with Angler Quick Reference, your indispensable pocket-sized guide to angling success. This comprehensive companion...



The Lupatus Stone: A Wicked Conjuring

The Lupatus Stone is a powerful artifact that has been used for centuries to perform dark and sinister rituals. It is said to be the key to unlocking...